

MAMMOTH TRAILS COMMITTEE MEETING

Thursday, April 12, 2018 @ 3pm

#### Mammoth Lakes Tourism and Recreation Conference Room

#### 2520 Main Street, Mammoth Lakes, California

www.mammothlakesrecreation.org | www.mammothtrails.org

NOTE: In compliance with the American with Disabilities Act, if you need special assistance to participate in this meeting, please call (760) 934-4932. Notification 48 hours prior to the meeting will enable MLR to make reasonable arrangements to ensure accessibility to this meeting. (28CFR 35.102-35.104 ADA Title II)

NOTE: All comments will be limited by the Chair to a speaking time of five-minutes.

#### ROLL CALL

Committee Members: Finlay Torrance, Dan Holler, Alan Jacoby, Elise Howell, John Mueller and David Page

#### PUBLIC COMMENT (On items not on the Agenda)

## ADMINISTRATIVE ITEMS

- 1. Approval of the agenda
- 2. Discussion: Nominations for open committee seat
- 3. Approval of the meeting minutes for February 08, 2018
  - a. Attachment 1
- 4. Fundraising Opportunities
  - a. Project #1 Horseshoe Lake Bridge
    - i. Direction from District Ranger
      - 1. Collaboration between USFS R5 Engineering / TOML Public Works
    - ii. Donor Acknowledgement Plaque
  - b. Project #2 SHARP Phase II CE Proposed Action
    - i. SHARP Phase II MLTPA Website
  - c. Project #3 SHARP Phase III EA Proposed Action
    - i. SHARP Phase III Interactive Map
- 5. MLTS Website Updates
  - a. Attachment 2
  - b. Link 1: MLTS Website
- 6. Trails Coordinator Updates
  - a. Winter Programs
    - i. Shady Rest Grooming
      - 1. Trail User Data

a. Attachment 3



- ii. USFS Winter Recreation Handout
  - 1. Link 2: Winter Recreation Handout
- iii. USFS Winter Multi-Use Network Temporary Signage
  - 1. Attachment 4
- iv. Poo Fairy Program
  - 1. Attachment 5
- 7. Public/Public Partnership Challenge Cost Share Agreement
  - a. Update from Town Manager
- 8. Reallocations
  - a. Attachment 6
- 9. Draft 2018/2019 Budget
  - a. Attachment 7

#### COMMITTEE MEMBER REPORTS

## REQUEST FOR FUTURE AGENDA ITEMS

#### ADJOURNMENT

To the next meeting of the Mammoth Trails Committee which will occur on June 14, 2018 at 3 pm. I hereby certify under penalty of perjury under the laws of the State of California that the foregoing agenda was posted in the Mammoth Lakes Tourism & Recreation outside showcase not less than 72 hours prior to the meeting dated as April 12, 2018.

Matt McClain, MLR Executive Director





.(760)-709-0620 mammothlakesrecreation.org

Mammoth Trails Committee Meeting February 8, 2018 | 3:00PM Mammoth Lakes Tourism and Recreation Conference Room 2520 Main Street, Mammoth Lakes, CA 93546

#### ROLL CALL

Chair Page called the meeting to order at 3:00 p.m. at the Mammoth Lakes Tourism and Recreation Conference Room, 2520 Main St, Mammoth Lakes, CA 93546. Present: Finlay Torrance, Dan Holler, Alan Jacoby, Elise Howell, John Mueller, Ted Dardzinski and David Page

#### PUBLIC COMMENT

Joel Rathje – Introduced the acting Recreational Officer for the Inyo National Forest, Kerry Wood.

#### Ted Dardzinski –

Noticed that there are more people walking on Lake Mary Road rather than utilizing the sidewalks due to a sheet of ice on the bike path. This is making it dangerous for pedestrians, bikers and cars using Lake Mary. Wondering if there is a way to scrape off the ice in the future.

#### Caroline Casey, Eastern Sierra Velo -

ESV is very interested in supporting Mammoth Bike Month however possible. Would like the committee to consider moving the bike month to September.

#### Joel Rathje –

The Outdoor Recreation Coordinator position for Mono County has been developed withing an agreement between the County, Town of Mammoth Lakes, and the US Forest Service. Town Council discussed and considered the position last night, February 7, 2018 at their Town Council Meeting.

#### ADMINISTRATIVE ITEMS

1. The Committee approved the Agenda.



- Minutes from December 14, 2017 were approved with the amendment that David Harvey's public comment on a Summer 2019 project be changed to Summer 2018. (M, Howell; S, Dardzinski 7-0)
- 3. May is National Bike Month MTC Involvement?
  - **a.** The Committee discussed National Bike Month and agreed that September would be the most optimal time.
  - **b.** Cal Trans will be taking the lead on the May Bike Month.
- 4. Senate Bill 5 on June 2018 ballot Proposition 68
  - **a.** Joel Rathje gave the background on Proposition 68.
  - **b.** This bill will help with the Lakes Basin Project and will allow major for major grant funding opportunities for our trails programs.
- 5. SHARP Environmental NEPA/CEQA Update
  - Joel Rathje gave an update on the current state of the SHARP Environmental NEPA/CEQA projects.
    - i. Recent tweaks of the current trails plans will allow for more access and safer use of the multi-use trails.
    - ii. Expanded scope of project from 9 trails to 28 trials.
- 6. Funding Strategy MLTS Signage
  - MLTS wants to look at a long-term funding plan for updating, replacing and adding new signage. This plan should not use Measure R as a supplanting funding stream.
    - i. Want to look at all funding possibilities like partnering with MLR and ESIA.
- 7. Opportunity for Fundraising
  - a. Horseshoe Lake Bridge



- i. 400 people/day use this bridge during the summer it's very important that this bridge is fixed sooner rather than later.
- ii. MLR to turn this into a capital project for fundraising.
- 8. Future Direction of MLTS
  - a. Kerry Wood from the USFS gave an update as to the direction of building new trails and opportunities for restoring our current trails for better multi-use.
  - b. Current winter trails are unreliable. If we get 18inches of snow then we will see winter grooming from MLTS.
- 9. MTC Meeting Schedule
  - a. Move the MTC meetings to every other month.
  - b. April 12, 2018.

## COMMITTEE MEMBER REPORTS

Dan Holler – Possible government shutdown tomorrow.

Finlay Torrence - \$130,000 to improve the trails on Mammoth Mountain this summer. They might have to cancel or move the date of the Kamikaze bike games but they are still working on it. Asked Joel to send him the PDF of the fat bike map and he will send it to the Tamarack hosts.

Alan Jacoby – Two upcoming scheduled fat bike races at Tamarack. They had to cancel today's race due to lack of snow. Tamarack hosts are also wanting to know when pamphlets will be available to show guests where to go for fat biking.

Ted Dardzinski – ESV and SEMBA are working together to put on more bike event series for everyone. The Cross Country series is a free event – they might see 70 people join this year.

David Page – No update

Elise Howell – No update



John Mueller – No update

#### FUTURE AGENDA ITEMS

None.

#### <u>ADJOURNMENT</u>

There being no further business to come before the Mammoth Trails Committee, the meeting was adjourned at 4:34 p.m.

Respectfully submitted,

Emily Woods

Program Administrator, Mammoth Lakes Recreation



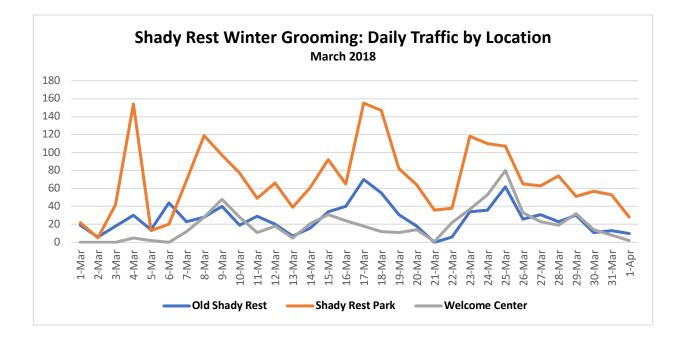
# Mammothtrails.org: Spring 2018 Website Updates via Sparkgeo

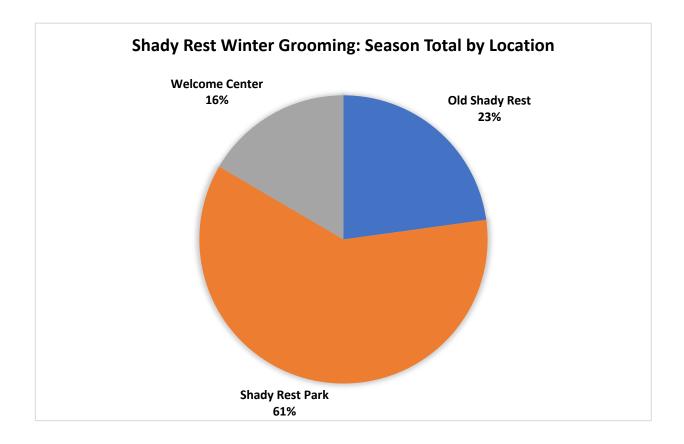
In House Upgrades:

- Updated mapping platform from original Tile Mill platform
  - Transition required a major restructuring of trail system GIS data and graphics
  - Shifted the ability to upload shape, geo information and all GIS data to in house
- Reloaded all line data, labeling and symbology
  - Allowed for necessary adjustments to map sub-region positioning
- Tech team tutorial session for new functionality
- CMS field adjustments and updates for clarity/efficiency during site updates
- Addressed formatting issues in Trail News blog WYWYS
- QC Pass to correct any typos or outstanding inconsistencies
  - Including updates to newly established naming conventions

Improved User Experience Upgrades:

- Upgraded search form for more robust functionality
- Added auto-fill capacity to search form
- Added capacity to easily toggle map to full screen and back
- Added Summer / Winter map toggle options
  - Trail data for summer and winter separated for clarity
- Improved functionality of map "Region" menu to toggle open and closed upon click
- Added "Trail Name" hover function to line data on map
- Improved hover functionality for rollover highlighting of summer vs. winter trails
- Improved responsiveness of site on problematic pages for better functionality on mobile devices
- Addition of a structural MLTS Projects page to be filled out in house and work in conjunction with MLTPA Trails Library/Archive
- Updating of content for all administrative pages, including adding comprehensive set of links to "Local Recreation Resources"





WINTER SAFET

INYO National Forest MULTI-USE WINTER TRAILS

<u>نا (۲)</u> کی کر کے



# **COMMON COURTESY & KINDNESS**

PLEASE ENJOY THIS FREE MULTI-USE TRAIL SYSTEM RESPONSIBLY:

- Respect other trail users. Be courteous and yield right of way. All users yield to grooming machines.
- All multi-use trails are two-way traffic.
- Always stay on the right-hand side of the trail. Pass on the left.
- Beware of blind turns! Slow down for oncoming traffic. Speed limit in congested areas is 15 mph.
- Please avoid all roads or areas posted with closures or restrictions, or as shown as closed on map.
- Keep your dog leashed at all times. Pick up and dispose of any dog waste on and off trails.

#### Winter Recreation Map Peaks Bridge Streams Mordic Skiine Alpine Skiing Ice Skating Sledding 8 Major Roads Unplowed Road Multi-Use Groomed T Vista Multi-Use Groomed Trails Groomed Under Special Permit Vista Gas Hospital Hut • Non-Motorized Trails Non-Mc Kiosk Lakes Phone Restroo Slow Zones Closed to S . Town Lakes Basin Clo // Tunnel Wilderness

#### Winter Recreation Guidelines

- Purpose-built fat bikes only:
   3.8" wide tires or wider with a recommended tire pressure = 6-10 PSI
- Fat bikes yield to all other users.
- If you leave a rut deeper than 2 inches or can't ride in a straight line... it's too soft to ride!
- FIRM SNOW is the BEST SNOW. Conditions may deteriorate over the course of the day. Beware of icy patches.
- Winter travel in the backcountry requires proper gear and appropriate clothing. Be self-sufficient!
- Use extreme caution when recreating at night. Be visible and use the brightest lights you can find.
- Be friendly! Have fun! Share the trail!

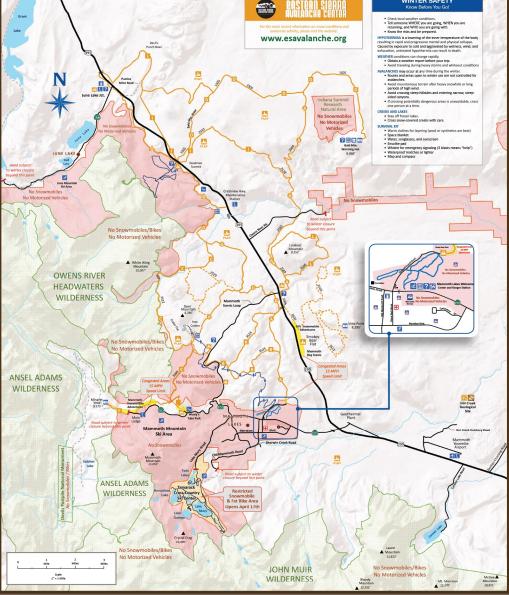
TRAIL GROOMING REPORT - Mammoth Ranger Station http://mammothweb.com/scripts/usfs/trailsreport.cfm (760) 924-5500

LODGING & VISITOR INFORMATION - Mammoth Lakes Touris www.VisitMammoth.com • 1-888-60-MAMMOTH (760) 934-2712



39 04

e Eastern Sierra Winter Recreation Map produced by the TOML in cooper with the USFS. 02018 Town of Mammoth Lakes – ALL RIGHTS RESERVED



395

Poo Fairy Station

Poo Fairy Station

Poo Fairy Station

Poo Fairy Station Poo Fairy Station

Meridian Blvd

Poo Fairy Station Poo Fairy Station

**B**oo Fairy Station

-Old Mammoth-Ro

5,200 Bags Dispersed





Total Bags Deployed to Date: 5200

#### MLTS FY 17/18 Program and Capital Projects - Q3 Reallocations

Program Allocation Balanc Capital Allocation Balanc Unallocated Fund Fund Balanc	e\$ s\$	208,266.92 210,121.33 640,461.35 1,058,849.60					al A	llocation Balance llocation Balance nallocated Funds Fund Balance	\$ \$ \$ \$	144,794.78 274,523.47 563,461.35 982,779.60
PROGRAM Project Name	Q	3 Start Balance	Q3	Expenditures	(	Q3 End Balance		Reallocation	C	4 Start Balance
		1-Jan	Ja	an 1 -Mar 31		31-Mar				1-Apr
Planning										
Shady Rest Inyo Craters (SRIC) - Planning	\$	7,427.08	\$	801.60	\$	6,625.48	\$	-	\$	6,625.48
Walk, Bike, Ride (WBR): MLTS Projects	\$	30,000.00	\$ \$	2,927.12	\$ \$	27,072.88	\$ \$		\$ \$	27,072.88
	<u>\$</u>	37,427.08 ALLOCATED	<u>&gt;</u>	3,728.72 EXPENDITURES	<u>&gt;</u>	33,698.36 BALANCE	<u>&gt;</u>		<u>&gt;</u>	33,698.36 BALANC
Design		ALLOCATED		EXPENDITURES		BALANCE				BALANC
MLTS Standards Manuals	\$	5,000.00	\$	3,580.72	\$	1,419.28	\$	-	\$	1,419.28
SHARP - Trail Alignment Studies	\$	408.40	\$	-	\$	408.40	\$	2,000.00	\$	2,408.40
LABSS - Trail Alignment Studies	\$	1,875.96	\$	25.69	\$	1,850.27	\$	-	\$	1,850.27
	\$	7,284.36	\$	3,606.41	\$	3,677.95	\$	2,000.00	\$	5,677.95
	_	ALLOCATED		EXPENDITURES		BALANCE	_		_	BALANC
Implementation										
Sherwins - Winter Access/Egress	\$	2,000.00	\$	-	\$	2,000.00	\$	(2,000.00)		-
Signage and Wayfinding - Map Updates & Repair	\$	8,326.51	\$	2,195.88	\$	6,130.63	\$	-	\$	6,130.63
	<u>\$</u>	10,326.51	<u>\$</u>	2,195.88	\$	8,130.63	\$	(2,000.00)	\$	6,130.63
		ALLOCATED		EXPENDITURES		BALANCE				BALANC
Operations										
MLTS Trails Coordinator	\$	47,500.00	\$	23,750.00	\$	23,750.00	\$	-	\$	23,750.00
Project Management Support MLTS Action Plan & Budget	\$ \$	13,602.41 1,762.56	\$ \$	5,525.13 809.39	\$ \$	8,077.28 953.17	\$ \$	- 1,000.00	\$ \$	8,077.28 1,953.17
MLTS Action Plan & Budget MLTS Communications	ş Ş	6,097.87	\$ \$	503.72	ş Ş	5,594.15	ې \$	(500.00)	ş Ş	5,094.15
MLTS Website - Operations and Maintenance	\$	9,819.25	\$	10,239.10	\$			3,000.00	\$	2,580.15
MLTS Website - Operations and Maintenance - TOML	ŝ	1,900.05	\$	2,400.00	\$		\$	500.00	\$	0.05
MLTS Website - TOML Tech Support	\$	500.00	Ş	-	\$	500.00	Ş	-	\$	500.00
MLTS Website - Content Development	\$	7,392.96	\$	5,023.62	\$	2,369.34	\$	-	\$	2,369.34
MLTS Data Library	\$	7,724.19	\$	2,468.26	\$	5,255.93	\$	-	\$	5,255.93
MLTS Data Library - TOML	\$	3,000.00	\$	219.27	\$	2,780.73	\$	-	\$	2,780.73
MLTS Interpretive Program	\$	735.39	\$	-	\$	735.39	\$	-	\$	735.39
MLTS Photo and Image Library	\$	3,560.12	\$	412.48	\$	3,147.64	\$	-	\$	3,147.64
	\$	103,594.80	<u>\$</u>	51,350.97	\$	52,243.83	\$	4,000.00	\$	56,243.83
		ALLOCATED		EXPENDITURES		BALANCE				BALANC
Maintenance										
MLTS Trails Days	\$	1,810.93	\$	347.67	\$	1,463.26	\$	7,000.00	\$	8,463.26
Soft Surface Trail Maintenance Program - TOML Soft Surface Trail Maintenance Program	\$ \$	5,998.13 4,925.89	\$ \$	- 241.26	\$ \$	5,998.13 4,684.63	\$ \$	2,500.00 (3,000.00)	\$ \$	8,498.13 1,684.63
MLTS Winter Grooming Program	\$ \$	4,925.89	\$ \$	4,422.92	\$ \$	9,985.54	ې \$	(3,000.00)	\$ \$	9,985.54
MLTS Winter Grooming Program - TOML	Ś	5,000.00	\$	4,422.52	Ś	4,950.92	\$	-	Ś	4,950.92
MLTS Trailhead Maintenance	Ş	2,867.69	\$	4,669.03	\$		\$	3,500.00	\$	1,698.66
MLTS Trailhead Maintenance - TOML	\$	5,001.00	\$	-	\$	5,001.00	\$	(3,000.00)	\$	2,001.00
	\$	40,012.10	\$	9,729.96	\$	30,282.14	\$	7,000.00	\$	37,282.14
		ALLOCATED		EXPENDITURES		BALANCE	-			BALANC
Stewardship									_	
Mammoth Trails	\$	4,254.37	\$	-	\$	4,254.37	\$	(2,000.00)		2,254.37
Adopt A Trail	\$	1,367.70	\$	-	\$	1,367.70	\$	(1,000.00)		367.70
	\$	5,622.07	<u>\$</u>	-	\$	5,622.07	\$	(3,000.00)	\$	2,622.07
		ALLOCATED		EXPENDITURES		BALANCE				BALANC
Marketing / Promotion			ć		ć	A 100 C -	ć		ć	
Maps and Trail Guides - Development	\$	4,000.00	\$	860.20	\$	3,139.80	\$	-	\$	3,139.80
	<u>\$</u>	4,000.00	<u>\$</u>	860.20	<u>\$</u>	3,139.80	<u>\$</u>		\$	3,139.80
		ALLOCATED		EXPENDITURES		BALANCE		NEW ALLOCATION		BALANC

Project Name	Q	3 Start Balance	Q3	Expenditures	0	Q3 End Balance		Reallocation	Q	4 Start Balance
			Ja	an 1 -Mar 31		31-Mar			\$	42,826.00
Design										
SHARP - Trail Design - TOML	\$	2,000.00	\$	96.46	\$	1,903.54	\$	10,000.00	\$	11,903.54
SHARP - Trail Design	\$	11,365.67	\$	-	\$	11,365.67	\$	(5,000.00)	\$	6,365.67
	\$	13,365.67	\$	96.46	\$	13,269.21	\$	5,000.00	\$	18,269.21
		ALLOCATED	_	EXPENDITURES	_	BALANCE	_			BALANO
mplementation										l i
SHARP Environmental - NEPA/CEQA - USFS/TOML	\$	151,559.72	\$	380.00	\$	151,179.72	\$	-	\$	151,179.72
SHARP Environmental - NEPA/CEQA	\$	8,138.78	\$	2,532.90	\$	5,605.88	\$	-	\$	5,605.88
SHARP - Trail Construction - TOML	\$	12,794.95	\$	-	\$	12,794.95	\$	60,000.00	\$	72,794.95
SHARP - Trail Construction	\$	2,042.65	\$	-	\$	2,042.65	\$	10,000.00	\$	12,042.65
Signage and Wayfinding - Map Updates & Repair - TOML	\$	17,636.33	\$	1,520.00	\$	16,116.33	\$	(6,000.00)	\$	10,116.33
	\$	192,172.43	\$	4,432.90	\$	187,739.53	\$	64,000.00	\$	251,739.53
		ALLOCATED		EXPENDITURES		BALANCE				BALANG
Maintenance										
MLTS Tool Library - TOML	\$	2,598.80	\$	-	\$	2,598.80	\$	-	\$	2,598.80
MLTS Tool Library	\$	1,984.43	\$	68.50	\$	1,915.93	\$	-	\$	1,915.93
	\$	4,583.23	\$	68.50	\$	4,514.73	\$	-	\$	4,514.73
		ALLOCATED		EXPENDITURES		BALANCE		NEW ALLOCATION		BALANG
CAPITAL ALLOCATION	\$	210,121.33	\$	4,597.86	\$	205,523.47	\$	69,000.00	\$	274,523.47
		440 200 25		EXPENDITURES	<u>,</u>	BALANCE		NEW ALLOCATION	<u>,</u>	BALANO
PROGRAM + CAPITAL		418,388.25	\$	76,070.00	\$	342,318.25	Ş	77,000.00	\$	419,318.2
UNALLOCATED FUNDS		640,461.35			Ş	640,461.35			Ş	563,461.35
FUND BALANCE	ş	1,058,849.60			ş	982,779.60			>	982,779.6

#### Mammoth Lakes Trail System FY 18/19 - Recommended Budget April 2018

FY 2018/2019					
112010/2013	18/19 Program Funding	\$	300,000.00		
	18/19 Capital Funding	÷	n/a		
	17/18 Carry Over		TBD		
	Fund Balance		TBD		
PROGRAM					
	Dreiset	De			
Project Name	Project Lead		commended Allocation		
	Leau		1-Jul		
Planning			T-Jui		
Shady Rest Inyo Craters (SRIC) - Planning	MLTPA	\$	15,000.00		
Walk, Bike, Ride (WBR): MLTS Projects	MLTPA	\$	8,000.00		
Walk, Bike, Mide (WBK). METS Trojects	WIETT A	\$	<b>23,000.00</b>		
		<u> </u>	ALLOCATED		
Design					
MLTS Standards Manuals	MLTPA	\$	2,500.00		
SHARP - Trail Alignment Studies	MLTPA	\$	2,000.00		
LABSS - Trail Alignment Studies	MLTPA	\$	2,000.00		
SRIC - Trail Alignment Studies	MLTPA	\$	2,000.00		
		\$	8,500.00		
			ALLOCATED		
Implementation					
Signage and Wayfinding - Map Updates & Re	pair MLTPA	\$	20,000.00		
		\$	20,000.00		
			ALLOCATED		
Operations					
MLTS Trails Coordinator	TOML	\$	99,750.00		
Project Management Support	MLTPA	\$	25,000.00		
MLTS Action Plan & Budget	MLTPA	\$	3,000.00		
MLTS Communications	MLTPA	\$	3,000.00		
MLTS Website - Operations and Maintenance		\$	5,250.00		
MLTS Website - Operations and Maintenance		\$	4,000.00		
MLTS Website - TOML Tech Support	TOML	\$	500.00		
MLTS Website - Content Development	MLTPA	\$	8,000.00		
MLTS Data Library	MLTPA	\$	7,000.00		
MLTS Data Library - TOML	TOML	\$	3,000.00		
MLTS Interpretive Program	MLTPA	\$ \$	1,000.00		
MLTS Photo and Image Library	MLTPA	ې \$	5,000.00 <b>164,500.00</b>		
		<u> </u>	ALLOCATED		
Maintenance					
MLTS Trails Days	MLTPA	\$	15,000.00		
Soft Surface Trail Maintenance Program - TO		\$	25,000.00		
Soft Surface Trail Maintenance Program	MLTPA	\$	10,000.00		
MLTS Winter Grooming Program	MLTPA	\$	15,000.00		
MLTS Winter Grooming Program - TOML	TOML	\$	5,000.00		
MLTS Trailhead Maintenance	MLTPA	\$	2,000.00		
MLTS Trailhead Maintenance - TOML	TOML	, \$	6,000.00		
		\$	78,000.00		
			ALLOCATED		

#### Mammoth Lakes Trail System FY 18/19 - Recommended Budget April 2018

Stewardship			
Mammoth Trails	MLTPA	\$	1,000.00
Adopt A Trail	MLTPA	\$	1,000.00
		\$	2,000.00
			ALLOCATED
Marketing/Promotion			
Maps and Trail Guides - Development	MLTPA	\$	4,000.00
		<u>\$</u>	4,000.00
			ALLOCATED
	TOTAL:	\$	300,000.00

CAPITAL					
Project Name	Project Lead	Recommended Allocation			
			1-Jul		
Design					
SHARP - Trail Design - TOML	TOML	\$	2,000.00		
SHARP - Trail Design	MLTPA	\$	3,000.00		
LABSS - Trail Design	MLTPA	\$	3,000.00		
LABSS - Trail Design - TOML	TOML	\$	2,000.00		
SRIC - Trail Design	MLTPA	\$	3,000.00		
SRIC - Trail Design TOML	TOML	\$	2,000.00		
		\$	15,000.00		
			ALLOCATED		
Implementation					
SHARP Environmental - NEPA/CEQA - USFS/TOML	TOML	\$	155,000.00		
SHARP Environmental - NEPA/CEQA	MLTPA	\$	5,000.00		
LABSS Environmental- NEPA/CEQA	MLTPA	\$	-		
LABSS Environmental - NEPA/CEQA - USFS/TOML	TOML		-		
SRIC Environmental - NEPA/CEQA	MLTPA	\$ \$	-		
SRIC Environmental- NEPA/CEQA - USFS/TOML	TOML	\$	-		
SHARP - Trail Construction - TOML	TOML	\$	100,000.00		
SHARP - Trail Construction	MLTPA	\$	20,000.00		
Signage and Wayfinding - Map Updates & Repair - TOML	TOML	\$	10,000.00		
		\$	290,000.00		
			ALLOCATED		
Maintenance					
MLTS Tool Library - TOML	TOML	\$	2,000.00		
MLTS Tool Library	MLTPA	\$	2,000.00		
		\$	4,000.00		
			ALLOCATED		
	TOTAL:	\$	309,000.00		
Program + Capit		ć.	600 000 00		
Program + Capit		Ş	609,000.00 ALLOCATED		
Upallo	cated Funds:		TDB		
Unallo	cateu runus:				

UNALLOCATED

**TBD** FUND TOTAL

Total: